# COMPOSITION OF PLANT COMMUNITIES DRIVEN BY ENVIRONMENTAL GRADIENTS IN ALPINE PASTURES AND COLD DESERT OF NORTHWESTERN HIMALAYA, PAKISTAN

## INAYAT-UR-RAHMAN<sup>1,2\*</sup>, AFTAB AFZAL<sup>1</sup>, ELSAYED FATHI ABD\_ALLAH<sup>3</sup>, ZAFAR IQBAL<sup>1</sup>, ABDULAZIZ A. ALQARAWI<sup>3</sup>, ABEER HASHEM<sup>4,5</sup>, EDUARDO SOARES CALIXTO<sup>6,7</sup>, NIAZ ALI<sup>1</sup> AND RANI ASMARAYANI<sup>8</sup>

<sup>1</sup>Department of Botany, Hazara University Mansehra-21300, Khyber Pakhtunkhwa, Pakistan <sup>2</sup>Missouri Botanical Garden, P.O. Box 299, St. Louis, MO 63166-0299, USA <sup>3</sup>Department of Plant Production, College of Food and Agriculture Science, King Saud University,

P.O. Box. 2460, Riyadh 11451, Saudi Arabia

<sup>4</sup>Botany and Microbiology Department, College of Science, King Saud University, P.O. Box. 2460,

Riyadh 11451, Saudi Arabia

<sup>5</sup>Mycology and Plant Disease Survey Department, Plant Pathology Research Institute,

Agriculture Research Center, Giza, Egypt

<sup>6</sup>Department of Biology, University of São Paulo, São Paulo, Brazil

<sup>7</sup>Department of Biology, University of Missouri St. Louis (UMSL), Saint Louis, MO, USA

<sup>8</sup>Herbarium Bogoriense, Research Center for Biology – Indonesian Institute of Sciences,

Cibinong 16911, West Java, Indonesia

\*Corresponding author: hajibotanist@outlook.com (ORCID ID: 0000-0003-3312-7975)

## Abstract

Alpine life zones exist at the cold edge above the tree line in mountains where tree species do not grow, however, a large plant diversity thrives due to alpine climate adaptations to short growing seasons and low temperatures. Keeping this phenomenon in view, study was designed to determine the influential environmental variables responsible for structuring the plant communities in the alpine pastures and cold desert of Northwestern Himalayas, Pakistan. The vegetation of the aforementioned study area was quantified by following the Line transect (50 meters) method along the geographic, slope, edaphic and climatic gradients. All the recorded data of plant species and environmental variables were analyzed by various statistical softwares' (*i.e.*, PCORD, CANOCO and R 3.6.1). Thirty-nine species recorded in 13 stands were grouped into two major plant communities (i.e., *Poa-Bistorta-Primula* and *Bistorta-Poa-Primula*). *Poa-Bistorta-Primula* community has the highest number of plant species (39 species) as well as the highest value of alpha and beta diversity (2.785 and 0.916, respectively) and Pielou's evenness (0.865) in *Bistorta-Poa-Primula* community. Due to the high elevation, severe low temperature is the feature throughout the growing season. Such severe climatic environment is worsened by xeric conditions which led to very short growing season from July to September. The recognized indicators of such harsh environment might be useful in monitoring variations in plant communities resulted in response to environmental changes.

Key words: Plants communities; Alpine zone; Environmental gradients; PC-ORD; Himalaya.

## Introduction

Alpine zones occurs above the tree line in mountains where trees are incapable of growing, nevertheless, another group of plants diversity thrives due to alpine climate adaptations (Nagy & Grabherr, 2009; Winkler et al., 2019). Occupying 3% vegetation land area on earth (Koerner, 2011), alpine zones host approximately 4% plants of the world (8000-10,000 species) (Körner, 2003). They are primarily perennial species adapted to this seasonally extreme environment. Alpine plant lifeforms include forbs, graminoids, mat-forming cushion species, and succulents (Jabis, 2018). The composition and diversity of plant species vary across the zones, due to latitudinal and altitudinal gradients, as well as across mountain ranges (Malanson et al., 2020). Geographically, the physical classes of alpine ecosystems varies on the basis of elevation, seasonality as well as water availability (Grabherr et al., 2010; Koerner, 2011), all of these govern the biotic makeup of plant communities.

The composition of alpine plant communities is driven, as in many other systems, by a combination of biotic and abiotic elements. Among the abiotic elements, altitude, seasonality, and water availability are greatly affecting the alpine ecosystems (Grabherr et al., 2010; Koerner, 2011), indeed these climatic elements overpower the biotic ones in these ecosystems that the impacts of climate change may be more noticeable than in lower altitudinal communities (Grabherr et al., 2000; Mohan, 2019). The alpine ecosystem experience extreme abiotic conditions, including long periods of snow cover, strong wind scouring, large temperature fluctuation, poor soil development, early- and late-season frosts and soil moisture dry-down during the growing season (Jabis, 2018). Since alpine environment is expected to experience a considerable rapid environmental change compared to lower elevation environment, the alpine environment presents a challenge to its plant inhabitants which are mostly long-lived species that could be slow to respond (Jabis, 2018).

Alpine ecosystems display micro-topographic relief that has historically structured communities on a relatively small scale (Scherrer & Körner, 2011). Distinct community types may exist in relatively close proximity based on small-scale differences in aspect, slope, or depressions that accumulating snow, thus generating dry meadow, wet meadow, or snow bed communities (Opedal *et al.*, 2015). This research aims to investigate plant communities in the alpine pastures and cold deserts at the great mountain system of Asia, the Himalayas. By examining the plant diversity among sites, while taking into account the various environmental variables, we intent to classify and examine the distinct plant communities in the region.

## **Materials and Methods**

**Study area:** The present field investigation was carried out in the alpine pastures and cold desert of Manoor Valley (34.68165 N to 34.83869 N latitude, and 73.57520 E to 73.73182 E longitude; 1580 to 4677 meter elevation above sea level), which is a mountainous valley (Fig. 1) in the Northwestern Himalayan belt of Pakistan (Rahman *et al.*, 2016a; b, 2018b; a, 2019). At the Himalayas, monsoon winds are the main source of precipitation as well as the primary determinant of erosion, climate, topography, and vegetation (Khan, 2012).

Field investigation, data sampling and plant identification: The vegetation of the alpine pastures and cold desert of the studied area was recorded from 13 stands and quantified by following the Line transect (50 meters) method (Haq et al., 2017) along the geographic, slope, edaphic and climatic gradients. The phytosociological attributes (i.e., density, frequency, cover and their relative values, and importance value index) were used for calculation of the data from each stand (Curtis & McIntosh, 1950; Curtis, 1959; Jayasuriya & Pemadasa, 1983). Global Positioning System (GPS) tool was used to record the locations of each sampling site, as well as the slope angle, aspect and exposure using clinometer feature of the tool. Within each sampling site, 200-400 g soil samples from the depth of 0-30 cm were collected from three random points (Rahman et al., 2015, 2017) and were processed for physicochemical analyses such as pH, soil texture, organic matter, phosphorous, nitrogen, potassium, calcium carbonate and electrical conductivity (Mc Lean, 1982; Soltanpour, 1991; Nelson & Sommers, 1996; Ravindranath & Ostwald, 2007;

Wilson & Bayley, 2012). Besides, the data regarding climatic variables was also measured using handheld weather station following (Rahman *et al.*, 2020a). Plants specimen collection, labeling, pressing and other herbarium work methodology was adopted following (Ijaz, 2014; Ijaz *et al.*, 2018). Their identification was done based on the Flora of Pakistan (Nasir & Ali, 1971-1989; Ali & Nasir, 1989-1991; Ali & Qaiser, 1995-2017). Voucher herbarium specimens were made for each plant species and deposited at the Herbarium of the Hazara University, Pakistan.

Statistical analyses: PC-ORD software (Haq et al., 2017) was used to identify plant communities (Rahman et al., 2020a) by processing Cluster analysis, two-way cluster analysis (Bano et al., 2018) and two way indicator species analysis. RStudio 4.0.0 and R 3.6.1 softwares (R Core Team, 2020) were used for processing Nonmultidimensional scaling ordination (NMDS) and Principal Component Analysis (PCA) (Terzi et al., 2019), GLM with Gaussian error distribution followed by Likelihood ratio test (Fox & Weisberg, 2018), Nonmultidimensional scaling ordination (NMDS) and Principal Component Analysis (PCA) (Oksanen et al., 2018; Terzi et al., 2019) canonical correspondence analysis and variation partitioning tests were performed using the software RStudio 4.0.0 (R Core Team, 2019). Detrended correspondence analysis (DCA) was done by using CANOCO version 5.

## Results

Thirty-nine plant species were record from thirteen stands in alpine pastures and cold desert (Fig. 2) of Manoor valley (Himalaya), Pakistan which completely lacks shrub and tree species. TWINSPAN grouped all the recorded alpine native species within 13 stands into two plant communities in response to climatic, edaphic, topographic and physiographic gradients (95% confidence level; Fig. 3a). TWCA further pointed out the distribution of species at each stand (Fig. 3b).

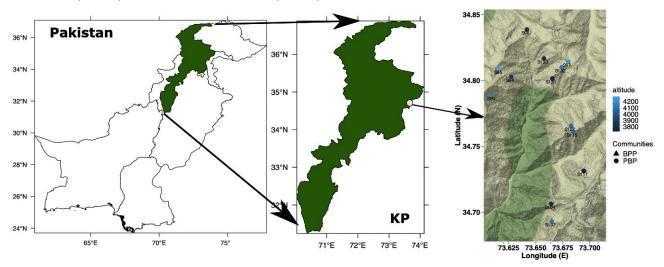


Fig. 1. Map of Manoor Valley indicating the studied sites with hosted plant communities. Triangles and circles indicate the vegetation of the alpine Poa-Bistorta-Primula (PBP) and Bistorta-Poa-Primula (BPP) communities, respectively, and the colour of each symbol demonstrates the altitudinal range.



Fig. 2. Panoramic views of alpine pastures and cold desert of the study area: a) Ansoo Lake (4127 m.a.s.l), b) route leading towards Ansoo Lake near Dhir, c) *Hylotelephium ewersii* (diagnostic species of cold desert community), d) alpine pastures indicating the indicator species (*Bistora affinis*).

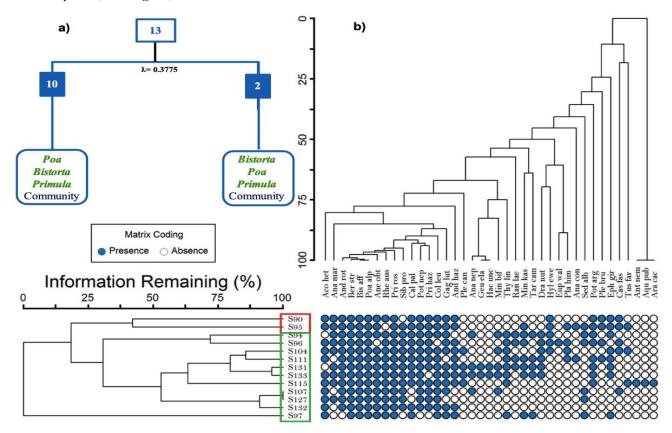


Fig. 3. Two Way Indicator Species Analysis (TWINSPAN) (a) and Two-way Cluster Analysis (TWCA) dendrogram (b) define two plant communities residing in the alpine pastures and cold desert of Manoor Valley. The tips of the dendrogram in bottom left and top right represent stands and plant species, respectively. Blue and white circles indicate the presence and absence of species in the sampling sites, respectively.

Plant Communities: The TWINSPAN results revealed the recognition of two major plant communities in the alpine pastures and cold desert of the studied area. Moreover, the description of the said communities along with their associates and influential environmental variables are as follows:

Poa-Bistorta-Primula community: This is the highest altitude (3724-4227 m) alpine pasture plant community recorded from 11 stands on 34.69306 - 34.83861 N and 73.62722 - 73.69444 E from south to northern aspect with 28° to 85° slope exposure (Fig. 4a, b). This community has higher species richness compared to the alpine cold desert plant community described below. All 39 species recorded in this research are found in this plant community. Poa alpina (9.57 IVI), Bistorta affinis (8.10 IVI) and Primula rosea (7.49 IVI) are the major indicators of this community. Other co-dominant alpine natives were Sibbaldia procumbens, Rheum australe, Bergenia stracheyi, Androsace rotundifolia and A. hazarica. Among the climatic gradients, temperature (average: 6.1°C), wind speed (3-6.5 m/sec, Fig. 5), humidity (51.8%) and dew point (12.1) were found to be the strong influential drivers of this community (Fig. 4d). The soil linked with this community was mostly loamy to sandy clay loamy in texture (Fig. 4c) with lowest ranges of potassium (196-206.9 mg/kg), pH (4.9-5.7) and organic matter (1.15-2.64%, Fig. 5).

Bistorta-Poa-Primula community: A total of two sites hosted BPP plant community, an alpine cold desert, on 34.78889 - 34.80889 N and 73.60750 - 73.61639 E (Fig. 4a, b) at an elevational range of 4145-4278 m. Only 26 plant species are recorded in this community. Leading indicators of this cold desert plant community are Bistorta affinis (15.29 IVI), Poa alpina (12.47 IVI) and Primula rosea (06.81 IVI). Other prominent associated herbs of this community are Bergenia stracheyi, Sibbaldia procumbens, Gagea lutea, Hylotelephium ewersii, Sedum album, Caltha palustris, Rheum australe, Primula hazarica and, Androsace rotundifolia. Located above the alpine pasture PBP community, this community experiences lower temperatures (average: 4.4°C) and higher wind speed (4.5-6.5 m/sec); these two climatic gradients are the key features of this community throughout the growing season (Fig. 4d). Such severe climatic environment (Fig. 5) was worsened by xeric conditions which led to very short growing season from July to September. This community grows in sandy loam soil and is driven by high phosphorous (8.1-9.3 mgkg<sup>-1</sup>), organic matter (1.49-1.79%), pH (4.7-4.9), calcium carbonate (2.18-6.34 mgkg<sup>-1</sup>) and potassium (200-203 mgkg-1, Fig. 5). Correlation between alpine pasture and cold desert plant communities and environmental gradients were illustrated through NMDS (Fig. 4a-d) and Principle Component Analysis (PCA, Fig. 4e).

**Species richness and diversity indices**: Maximum number of species, or species richness values, were recorded in *Poa-Bistorta-Primula* community (39 species) followed by *Bistorta-Poa-Primula* (26 species) of cold desert (Fig. 5, Table 1). High species richness

variability between the aforementioned communities might be due to altitudinal ranges differences and variability in other gradients. Within sampling sites, species richness values ranged from 14 (stand S127) to 27 species (stand S131; Fig. 5 and 6d, Table 1). Pielou's evenness index ranged between 0.7.66 to 0.865, the highest values belonged to the *Bistorta-Poa-Primula* community (0.865, Fig. 5). The Shannon Diversity indices (H') ranged from 2.075 to 2.785; the highest indices of PBP and BPP communities are 2.785 and 2.625, respectively (Fig. 5). The Simpson's dominance indices ranged between 0.822-0.916; the highest indices of PBP and BPP communities are 0.916 and 0.894, respectively (Fig. 5).

Ordination of species: Regarding the association among within all sampling sites, Detrended species, Correspondence Analysis (DCA) shows that Primula rosea, Bistorta affinis, Poa alpina, Gagea lutea, Geum elatum, Bergenia stracheyi, Anaphalis nepalensis, Androsace hazarica and Rheum australe were positively correlated with each other (Fig. 7a). Similarly, Sibbaldia procumbens, Anaphalis margaritacea, Potentilla nepalensis, Hylotelephium ewersii, Plantago himalaica and Dracocephalum nutans are positively correlated with each other, however, they are negatively associated with each other plant species. In the other hand, Sedum album, Euphorbia wallichii, Taraxacum compyloides and Tusilago farfara species are found isolated (Fig. 6a).

**Ordination of stands:** Regarding the association among sampling sites, DCA shows that five sites of PBP community (S107, S111, S127, S131, S132, and S133) are positively correlated with each other (Fig. 6b). The other five of its sites (S94, S96, S97, S104 and S115), however, are found to be isolated based on the variation in their environmental sets. NMDS ordination between the sampling sites with their respective species shows that BPP community is separated from the PBP community (Fig. 6c). Nevertheless, each stand consisted of different number of species ranged 14 (S127) to 27 species (S131, Fig. 6d).

Partial CCA: Total inertia results of CCA is 0.434, where the ten final variables (Temperature, Clay, pH, EC, Loam, Slope S, Longitude, Wet bulb, Slope N, and Altitude) together explained 89.5% of variation (sum of canonical eigenvalues is 0.388). The first two canonical axes explained 43% of variation. CCA model is significant with pseudo-F value=0.388; p<0.05; df=10 and permutations=999. Simple term effects are tested for the ten explanatory variables and showed that Clay, EC, and pH, in decreasing order of importance, are significant driver to species distribution (p<0.05; Table 2). The 10 explanatory variables are grouped into four classes: Climatic (Temperature, Wet bulb); Edaphic (Clay, pH, EC, Loam); Geographic (Longitude, Altitude); and Slope (Slope S, Slope N), and then, we performed variation partitioning tests (partial CCA) for all 15 possible classes (Table 3). Class [b] is the most explanatory variable (94.4%), followed by class [c] (77.8%), [j] (62.6%) and class [1] (38.8%) (Fig. 7).

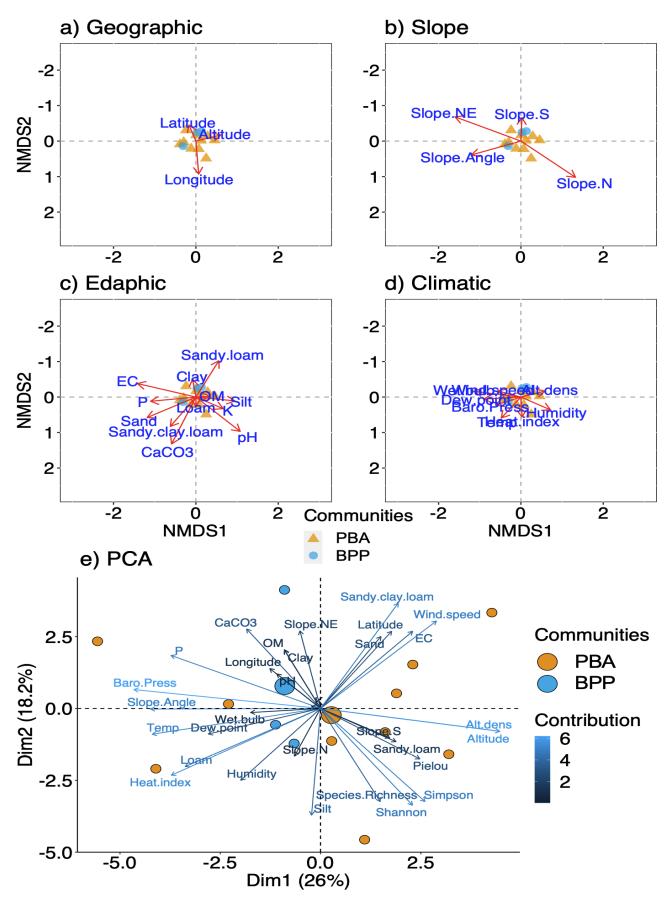


Fig. 4. Correlation between alpine vegetation and environmental gradients (geographic, slope, edaphic, climatic) visualized through Nonmultidimensional Scaling Ordination (NMDS; a-d) and Principle Component Analysis (PCA; e). Direction and length of the arrows indicate the correlation of each environmental gradient and the strength of the gradient, respectively. which helped in structuring of these plant communities. Yellow and blue circles indicate the vegetation of the alpine Poa-Bistorta-Primula (PBP) and Bistorta-Poa-Primula (BPP) communities, respectively, and the size of each circle demonstrates the ecological amplitude of the communities.

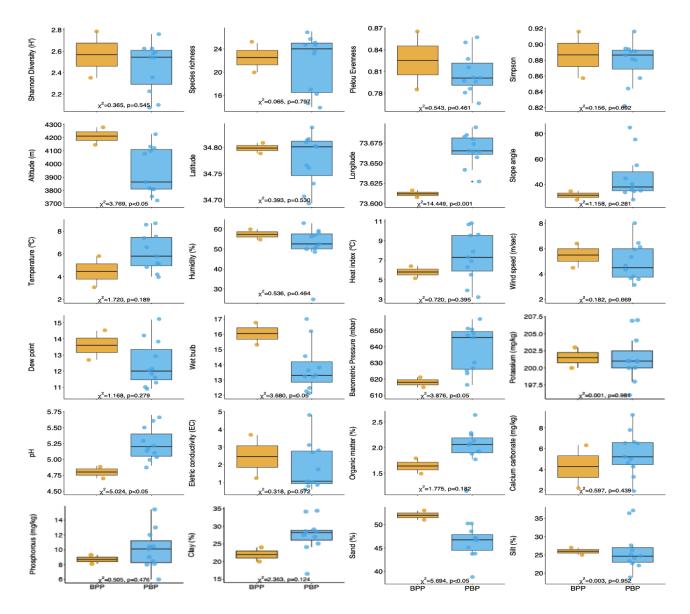


Fig. 5: Relationship between environmental gradients and two plant communities (*i.e., Poa-Bistorta-Primula* and *Bistorta-Poa-Primula*): **a)**. Species richness, **b)**. Pielou's evenness, **c)**. Alpha diversity (Shannon diversity), **d)**. Beta diversity (Simpson's diversity) among two plant communities in relation to elevational gradient. **e-x)**. Relationship of the two plant communities with other geographic, slope, climatic and edaphic gradients. In each diagram, left and right box plots represent BPP and PBP communities, respectively. (For complete name of plant communities see Figure 3).

| Table 1. Species richness. | Pielou's evenness, Shannon | diversity and Simpson | dominance indices of each stand. |
|----------------------------|----------------------------|-----------------------|----------------------------------|
|                            |                            |                       |                                  |

| Stands | Altitude  | Shannon | Species  | Pielou's | Simpson |
|--------|-----------|---------|----------|----------|---------|
|        | (m.a.s.l) | index   | richness | Evenness | index   |
| S104   | 3810.0    | 2.581   | 25       | 0.802    | 0.895   |
| S107   | 4122.0    | 2.227   | 17       | 0.786    | 0.857   |
| S115   | 4078.0    | 2.595   | 23       | 0.828    | 0.891   |
| S127   | 4099.0    | 2.100   | 14       | 0.796    | 0.844   |
| S132   | 4132.0    | 2.075   | 15       | 0.766    | 0.822   |
| S90    | 4145.0    | 2.352   | 20       | 0.785    | 0.857   |
| S95    | 4278.0    | 2.625   | 25       | 0.815    | 0.894   |
| S96    | 3817.0    | 2.760   | 25       | 0.857    | 0.916   |
| S97    | 4227.0    | 2.357   | 16       | 0.850    | 0.880   |
| S111   | 3724.0    | 2.545   | 24       | 0.801    | 0.886   |
| S94    | 3863.0    | 2.785   | 25       | 0.865    | 0.916   |
| S131   | 3753.0    | 2.626   | 27       | 0.797    | 0.891   |
| S133   | 3808.0    | 2.544   | 26       | 0.781    | 0.881   |

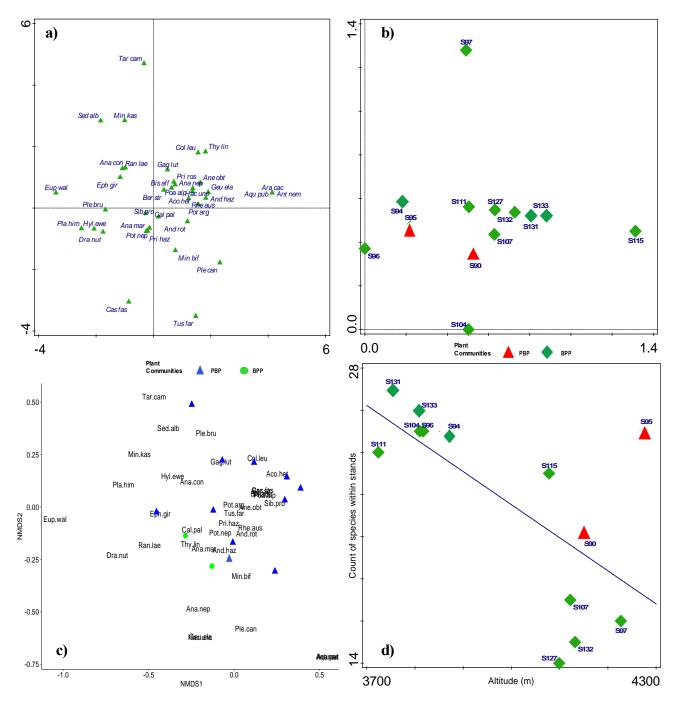


Fig. 6. **a-b**). DCA ordination of **a**). alpine plant species (39 species) and **b**). sampling sites (13 sites; Green diamonds and red triangles represent PBP and BPP communities, respectively). **c**). NMDS of stands with their associated species (blue triangles green circles represent indicate *Poa-Bistorta-Primula* and *Bistorta-Poa-Primula* communities, respectively) and **d**). Species richness within each stand.

| Table 2. The contribution a | and ranking of the studie | d gradients Significant | p-values are displayed in bold. |
|-----------------------------|---------------------------|-------------------------|---------------------------------|
| Table 2, The contribution a | ma ranking or the staute  | a grautento, orginitant | p-values are displayed in bold. |

| Gradients | Df | <b>Chi-square</b> | F      | <b>Pr(&gt;F)</b> |
|-----------|----|-------------------|--------|------------------|
| Temp      | 1  | 0.030968          | 13.641 | 0.212            |
| Clay      | 1  | 0.058969          | 25.976 | 0.006            |
| рН        | 1  | 0.048957          | 21.566 | 0.025            |
| EC        | 1  | 0.054214          | 23.882 | 0.016            |
| Loam      | 1  | 0.037965          | 16.724 | 0.091            |
| Slope (S) | 1  | 0.034124          | 15.032 | 0.164            |
| Longitude | 1  | 0.034802          | 15.330 | 0.140            |
| Wet bulb  | 1  | 0.023312          | 10.269 | 0.479            |
| Slope (N) | 1  | 0.035768          | 15.756 | 0.105            |
| Altitude  | 1  | 0.029726          | 13.094 | 0.211            |

| Individual fraction | Adjusted R2 | Variation explained (%) | % of all | Df |
|---------------------|-------------|-------------------------|----------|----|
| [a]                 | 0.055       | 30.7                    | 12.8     | 2  |
| [b]                 | 0.170       | 94.4                    | 39.1     | 3  |
| [c]                 | 0.140       | 77.8                    | 32.2     | 3  |
| [d]                 | -0.056      | -31.3                   | -13.0    | 2  |
| [e]                 | -0.100      | -55.5                   | -23.0    | 0  |
| [ <b>f</b> ]        | -0.145      | -80.6                   | -33.4    | 0  |
| [g]                 | 0.009       | 5.1                     | 2.1      | 0  |
| [h]                 | -0.010      | -5.3                    | -2.2     | 0  |
| [i]                 | -0.004      | -2.3                    | -0.9     | 0  |
| [j]                 | 0.113       | 62.6                    | 26.0     | 0  |
| [k]                 | 0.001       | 0.4                     | 0.2      | 0  |
| [1]                 | 0.070       | 38.8                    | 16.1     | 0  |
| [m]                 | -0.019      | -10.6                   | -4.4     | 0  |
| [n]                 | -0.093      | -51.5                   | -21.3    | 0  |
| [0]                 | 0.046       | 25.3                    | 10.5     | 0  |
| Total explained     | 0.180       | 98.2                    | 40.7     | 10 |
| All variation       | 0.434       | /                       | 100      |    |

Table 3. Variation partitioning analysis of four variable classes (climatic, edaphic, geographic, and slope) (Fig. 7).

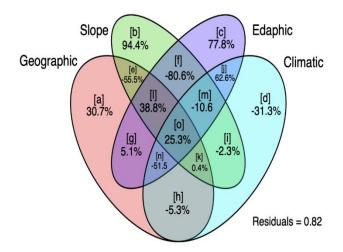


Fig. 7. Venn diagram (Legendre, 2008) showing variation partitioning results (partial CCA) and contribution (%) of the four variable groups studied (climatic, edaphic, geographic, and slope).

## Discussion

This study investigated the plant community in the alpine zone of Manoor Valley, part of the Himalayas. We found a total of 39 plant species distributed in two types of plant communities, the alpine pastures (PBP, Poa-Bistorta-Primula community; 3724-4227 m) and the cold dessert (BPP, Bistorta-Poa-Primula community; 4145-4278 m). The vegetation is dominated by herbaceous layers, which might be due to harsh environment conditions, and characterized by Poa alpina, Bistorta affinis, Primula rosea, Rheum australe, Bergenia stracheyi and Androsace hazarica. Similar pattern was observed in the neighboring valley in the Himalayas, Naran Valley, which is differentiated into different communities based on the altitude (Khan, 2012). Due to the high elevation, alpine ecosystems are strongly controlled by extremely low temperature throughout the growing season (Körner, 2003; Rahman et al., 2020b). Low temperature is the key feature throughout the

growing season of alpine flora as it might be due to the high elevation. Such severe climatic environment is worsened by xeric conditions which led to very short growing season from July to September, with similarities to the Trans-Himalayan (Kala and Mathur, 2002) and Tibetan Plateau of the Karakorum Mountains (Eberhardt *et al.*, 2007; Marston, 2008).

The alpine pastures (3724-4227 m) and cold desert (4145-4278 m) of the study area were characterized by Poa alpina, Bistorta affinis, Primula rosea, Rheum australe, Bergenia stracheyi and Androsace hazarica. Alpine plant communities vary, and their environmental covariates could influence their response to climate change (Malanson et al., 2017). Understanding the underlying determinants of the diversity of alpine vegetation might help to anticipate the effects of climate change (Malanson et al., 2017, 2019; Amagai et al., 2018). Regional plant diversity in alpine habitats is expected to change as a result of global warming due to shifts in temperature niches and species' distributions (Ohler et al., 2020), which may result in increased competition because species distributions shifts to higher elevations followed by the assembly of new communities (Pauli et al., 2012; Steinbauer et al., 2018). A decade ago, similar alpine vegetation of Manoor Valley (this study; i.e., Rheum australe, Sibbaldia procumbens, Poa alpina, Bergenia strachevi, Thymus linearis and Bistorta affinis) was recorded in allied valley (Naran Valley) at lower altitudinal ranges of (3300-4000 m.a.s.l) (Khan et al., 2011; Khan, 2012). Such variability in the indicators and other co-dominants strongly affect species richness through the modification of plant-plant interactions, including competition and facilitation (Michalet et al., 2014; Olsen & Klanderud, 2014; Amagai et al., 2018).

## Conclusions

This research recognizes two plant communities in alpine pastures and cold desert of Manoor Valley of the Himalayas. Among the main influential drivers of alpine plant diversity and community structuring are low temperature, wind speed and species interactions (Cavieres *et al.*, 2014; Mayor *et al.*, 2017). Nevertheless, plant community composition and diversity are not only shaped by environmental gradients but also by local micro-abiotic filtering (Conti *et al.*, 2017). The recognized indicators of such harsh environment might be useful in monitoring variations in plant communities resulted in response to environmental changes.

#### Acknowledgments

The first author (Inayat Ur Rahman) would like to thank the Higher Education Commission (HEC), Pakistan, for granting a scholarship under the International Research Support Initiative Program (IRSIP) to conduct a research work at Missouri Botanical Garden, Saint Louis, MO, USA. The authors would like to extend their sincere appreciation to the Researchers Supporting Project Number (RSP-2020/134), King Saud University, Riyadh, Saudi Arabia.

#### References

- Ali, S.I. and Y.J. Nasir. 1989-1991. Flora of Pakistan. (Eds.): Ali, S.I. and Y.J. Nasir. Department of Botany, University of Karachi, Karachi and National Herbarium, Islamabad.
- Ali, S.I. and M. Qaiser. 1995-2017. *Flora of Pakistan*. Department of Botany, University of Karachi, Karachi.
- Amagai, Y., G. Kudo and K. Sato. 2018. Changes in alpine plant communities under climate change: Dynamics of snowmeadow vegetation in northern Japan over the last 40 years. *Appl. Veg. Sci.*, 21: 561-571.
- Bano, S., S.M. Khan, J. Alam, A.A. Alqarawi, E.F. Abd\_Allah, Z. Ahmad, I.U. Rahman, H. Ahmad, A. Aldubise and A. Hashem. 2018. Eco-Floristic studies of native plants of the Beer Hills along the Indus River in the districts Haripur and Abbottabad, Pakistan. *Saudi J. Biol. Sci.*, 25: 801-810.
- Cavieres, L.A., R.W. Brooker, B.J. Butterfield, B.J. Cook, Z. Kikvidze, C.J. Lortie, R. Michalet, F.I. Pugnaire, C. Schöb, S. Xiao, F. Anthelme, R.G. Björk, K.J.M. Dickinson, B.H. Cranston, R. Gavilán, A. Gutiérrez-Girón, R. Kanka, J.-P. Maalouf, A.F. Mark, J. Noroozi, R. Parajuli, G.K. Phoenix, A.M. Reid, W.M. Ridenour, C. Rixen, S. Wipf, L. Zhao, A. Escudero, B.F. Zaitchik, E. Lingua, E.T. Aschehoug and R.M. Callaway. 2014. Facilitative plant interactions and climate simultaneously drive alpine plant diversity. *Ecol. Lett.*, 17: 193-202.
- Conti, L., F. de Bello, J. Lepš, A.T.R. Acosta and M. Carboni. 2017. Environmental gradients and micro-heterogeneity shape fine-scale plant community assembly on coastal dunes. J. Veg. Sci., 28: 762-773.
- Curtis, J.T. 1959. *The vegetation of Wisconsin: an ordination of plant communities*. University of Wisconsin Pres.
- Curtis, J.T. and R. McIntosh. 1950. The interrelations of certain analytic and synthetic phytosociological characters. *Ecology*, 31: 434-455.
- Eberhardt, E., W.B. Dickoré and G. Miehe. 2007. Vegetation Map of the Batura Valley (Hunza Karakorum, North Pakistan)(Die Vegetation des Batura-Tals (Hunza-Karakorum, Nord-Pakistan). *Erdkunde*, 93-112.
- Fox, J. and S. Weisberg. 2018. An R companion to applied regression. Sage Publications, California.
- Grabherr, G., M. Gottfried and H. Pauli. 2000. GLORIA: a global observation research initiative in alpine environments. *Mt. Res. Dev.*, 20: 190-191.

- Grabherr, G., M. Gottfried and H. Pauli. 2010. Climate Change Impacts in Alpine Environments. *Geogr. Compass*, 4: 1133-1153.
- Haq, F., H. Ahmad, Z. Iqbal, M. Alam and A. Aksoy. 2017. Multivariate approach to the classification and ordination of the forest ecosystem of Nandiar valley western Himalayas. *Ecol. Indic.*, 80: 232-241.
- Ijaz, F. 2014. Biodiversity and traditional uses of plants of Sarban Hills, Abbottabad. M.Phil dissertation, Hazara University Manehra, Khyber Pakhtunkhwa, Pakistan.
- Ijaz, F., I.. Rahman, Z. Iqbal, J. Alam, N. Ali and S.. Khan. 2018. Ethno-ecology of the healing forests of Sarban Hills, Abbottabad, Pakistan: an economic and medicinal appraisal. In: (Ed.): Ozturk, K.R.H. M. *Plant & Human Health.* Springer International Publishing AG. pp. 675-706.
- Jabis, M.D. 2018. Climate Change Impacts in Alpine Plant Communities. PhD dissertation, University of California, Berkeley, USA.
- Jayasuriya, A.H.M. and M.A. Pemadasa. 1983. Factors affecting the distribution of tree species in a dry zone montane forest in Sri Lanka. J. Ecol., 571-583.
- Kala, C.P. and V.B. Mathur. 2002. Patterns of plant species distribution in the Trans-Himalayan region of Ladakh, India. J. Veg. Sci., 13: 751-754.
- Khan, S. 2012. Plant communities and vegetation ecosystem services in the Naran Valley, Western Himalaya. Ph.D. dissertation, University of Leicester, UK.
- Khan, S.M., D.M. Harper, S. Page and H. Ahmad. 2011. Species and community diversity of vascular flora along environmental gradient in Naran Valley: A multivariate approach through indicator species analysis. *Pak. J. Bot.*, 43: 2337-2346.
- Koerner, C. 2011. The Grand Challenges in Functional Plant Ecology.
- Körner, C. 2003. Alpine plant life: functional plant ecology of high mountain ecosystems; with 47 tables. Springer Science & Business Media.
- Legendre, P. 2008. Studying beta diversity: ecological variation partitioning by multiple regression and canonical analysis. *J. Plant Ecol.*, 1: 3-8.
- Malanson, G.P., E.L. Nelson, D.L. Zimmerman and D.B. Fagre. 2020. Alpine plant community diversity in species–area relations at fine scale. *Arctic, Antarct. Alp. Res.*, 52: 41-46.
- Malanson, G.P., L.M. Resler, D.R. Butler and D.B. Fagre. 2019. Mountain plant communities: Uncertain sentinels? *Prog. Phys. Geogr. Earth Environ.*, 43: 521-543.
- Malanson, G.P., D.L. Zimmerman, M. Kinney and D.B. Fagre. 2017. Relations of alpine plant communities across environmental gradients: Multilevel versus multiscale analyses. Ann. Assoc. Am. Geogr., 107: 41-53.
- Marston, R.A. 2008. Land, life, and environmental change in mountains. Ann. Assoc. Am. Geogr., 98: 507-520.
- Mayor, J.R., N.J. Sanders, A.T. Classen, R.D. Bardgett, J.C. Clément, A. Fajardo, S. Lavorel, M.K. Sundqvist, M. Bahn, C. Chisholm, E. Cieraad, Z. Gedalof, K. Grigulis, G. Kudo, D.L. Oberski and D.A. Wardle. 2017. Elevation alters ecosystem properties across temperate treelines globally. *Nature*, 542: 91-95.
- Mc Lean, E.O. 1982. Soil pH and Lime requirement. In: (Eds.): Methods of soil analysis Part 2 Chemical and Microbiological Properties. Page, A.L., R.H. Miller and D.R. Keeney. American Society of Agronomy, Inc. Soil Science Society of America, Inc., Madison, Wisconsin, USA. pp. 199-223.
- Michalet, R., C. Schöb, C.J. Lortie, R.W. Brooker and R.M. Callaway. 2014. Partitioning net interactions among plants along altitudinal gradients to study community responses to climate change. *Funct. Ecol.*, 28: 75-86.

- Mohan, J.E. 2019. Ecosystem Consequences of Soil Warming: Microbes, Vegetation, Fauna and Soil Biogeochemistry. Academic Press.
- Nagy, L. and G. Grabherr. 2009. The biology of alpine habitats Oxford University Press.
- Nasir, E. and S.I. Ali. 1971-1989. *Flora West of Pakistan.* (Eds.): Nasir, E. and S.I. Ali. National Herbarium, Karachi.
- Nelson, D.W. and L.E. Sommers. 1996. Total carbon, organic carbon, and organic matter. In: *Methods ofSoil Analysis. Part 3. Chemical Method.* (Eds.): Sparks, D.L., A.L. Page, P.A. Helmke, R.H. Loeppert, P.N. Soltanpour, M.A. Tabatabai, C.T. Johnston and M.E. Summer. Soil Science Society of America and American Society of Agronomy, Madison, WI 53711, USA. pp.961–1010.
- Ohler, L.-M., M. Lechleitner and R.R. Junker. 2020. Microclimatic effects on alpine plant communities and flower-visitor interactions. *Sci. Rep.*, 10: 1366.
- Oksanen, J., F.G. Blanchet, M. Friendly, R. Kindt, P. Legendre, D. McGlinn, P.R. Minchin, R.B. O'Hara, G.L. Simpson, P. Solymos, M.H.H. Stevens, E. Szoecs and H. Wagner. 2018. vegan: Community Ecology Package. R package version 2.5-3.
- Olsen, S.L. and K. Klanderud. 2014. Biotic interactions limit species richness in an alpine plant community, especially under experimental warming. *Oikos*, 123: 71-78.
- Opedal, Ø.H., W.S. Armbruster and B.J. Graae. 2015. Linking small-scale topography with microclimate, plant species diversity and intra-specific trait variation in an alpine landscape. *Plant Ecol. Divers*, 8: 305-315.
- Pauli, H., M. Gottfried, S. Dullinger, O. Abdaladze, M. Akhalkatsi, J.L.B. Alonso, G. Coldea, J. Dick, B. Erschbamer, R.F. Calzado, D. Ghosn, J.I. Holten, R. Kanka, G. Kazakis, J. Kollár, P. Larsson, P. Moiseev, D. Moiseev, U. Molau, J.M. Mesa, L. Nagy, G. Pelino, M. Puşcaş, G. Rossi, A. Stanisci, A.O. Syverhuset, J.-P. Theurillat, M. Tomaselli, P. Unterluggauer, L. Villar, P. Vittoz and G. Grabherr. 2012. Recent Plant Diversity Changes on Europe's Mountain Summits. *Science*, (80.). 336: 353 LP 355.
- R Core Team. 2019. R: A language and environment for statistical computing.
- R Core Team. 2020. R: A language and environment for statistical computing.
- Rahman, I.U., A. Afzal, Z. Iqbal, R.W. Bussmann, H. Alsamadany, E.S. Calixto, G.M. Shah, R. Kausar, M. Shah, N. Ali and F. Ijaz. 2020a. Ecological gradients hosting plant communities in Himalayan subalpine pastures: Application of multivariate approaches to identify indicator species. *Ecol. Inform.*, 101162.
- Rahman, I.U., A. Afzal, Z. Iqbal, R. Hart, E.F. Abd\_Allah, A.A. Alqarawi, M.S. Alsubeie, E.S. Calixto, F. Ijaz, N. Ali, R. Kausar, M. Shah and R.W. Bussmann. 2020b. Response of plant physiological attributes to altitudinal gradient: Plant adaptation to temperature variation in the Himalayan region. *Sci. Total Environ.*, 706: 135714.
- Rahman, I.U., A. Afzal, Z. Iqbal, R. Hart, E.F. Abd\_Allah, A. Hashem, M.F. Alsayed, F. Ijaz, M. Shah, R.W. Bussmann and E.S. Calixto. 2019. Herbal teas and drinks: Folk medicine of the Manoor valley, Lesser Himalaya, Pakistan. *Plants*, 8: 1-18.
- Rahman, I.U., A. Afzal, Z. Iqbal, F. Ijaz, N. Ali, M. Asif, J. Alam, A. Majid, R. Hart and R.W. Bussmann. 2018a. First insights

into the floristic diversity, biological spectra and phenology of Manoor valley, Pakistan. P. J. Bot., 50: 1113-1124.

- Rahman, I.U., A. Afzal, Z. Iqbal, F. Ijaz, N. Ali and R.W. Bussmann. 2018b. Traditional and ethnomedicinal dermatology practices in Pakistan. *Clin. Dermatol.*, 36: 310-319.
- Rahman, I.U., A. Afzal, Z. Iqbal, F. Ijaz, S.M. Khan, S.. Khan, A.H. Shah, K. Khan and N. Ali. 2015. Influence of different nutrients application in nutrient deficient soil on growth and yield of onion. *Bangladesh J. Bot.*, 44: 613-619.
- Rahman, I.U., F. Ijaz, A. Afzal and Z. Iqbal. 2017. Effect of foliar application of plant mineral nutrients on the growth and yield attributes of chickpea (*Cicer arietinum* L.) Under nutrient deficient soil conditions. *Bangladesh J. Bot.*, 46: 111-118.
- Rahman, I.U., F. Ijaz, A. Afzal, Z. Iqbal, N. Ali and S.M.S.M. Khan. 2016a. Contributions to the phytotherapies of digestive disorders: Traditional knowledge and cultural drivers of Manoor Valley, Northern Pakistan. J. Ethnopharmacol., 192: 30-52.
- Rahman, I.U., F. Ijaz, Z. Iqbal, A. Afzal, N. Ali, M. Afzal, M.A.M.A. Khan, S. Muhammad, G. Qadir and M. Asif. 2016b. A novel survey of the ethno medicinal knowledge of dental problems in Manoor Valley (Northern Himalaya), Pakistan. J. Ethnopharmacol., 194: 877-894.
- Ravindranath, N.H. and M. Ostwald. 2007. Carbon inventory methods: handbook for greenhouse gas inventory, carbon mitigation and roundwood production projects. Springer International Publishing AG.
- Scherrer, D. and C. Körner. 2011. Topographically controlled thermal-habitat differentiation buffers alpine plant diversity against climate warming. J. Biogeogr., 38: 406-416.
- Soltanpour, P.N. 1991. Determination of nutrient availability and elemental toxicity by AB-DTPA soil test and ICPS. *Advances in soil science*. Springer, New York, NY. pp. 165-190.
- Steinbauer, M.J., J.-A. Grytnes, G. Jurasinski, A. Kulonen, J. Lenoir, H. Pauli, C. Rixen, M. Winkler, M. Bardy-Durchhalter, E. Barni, A.D. Bjorkman, F.T. Breiner, S. Burg, P. Czortek, M.A. Dawes, A. Delimat, S. Dullinger, B. Erschbamer, V.A. Felde, O. Fernández-Arberas, K.F. Fossheim, D. Gómez-García, D. Georges, E.T. Grindrud, S. Haider, S. V Haugum, H. Henriksen, M.J. Herreros, B. Jaroszewicz, F. Jaroszynska, R. Kanka, J. Kapfer, K. Klanderud, I. Kühn, A. Lamprecht, M. Matteodo, U.M. di Cella, S. Normand, A. Odland, S.L. Olsen, S. Palacio, M. Petey, V. Piscová, B. Sedlakova, K. Steinbauer, V. Stöckli, J.-C. Svenning, G. Teppa, J.-P. Theurillat, P. Vittoz, S.J. Woodin, N.E. Zimmermann and S. Wipf. 2018. Accelerated increase in plant species richness on mountain summits is linked to warming. *Nature*, 556: 231-234.
- Terzi, M., S. Bogdanović, F.S. D'Amico and N. Jasprica. 2019. Rare plant communities of the Vis Archipelago (Croatia). *Bot. Lett.*, 1–14.
- Wilson, M.J. and S.E. Bayley. 2012. Use of single versus multiple biotic communities as indicators of biological integrity in northern prairie wetlands. *Ecol. Indic.*, 20: 187-195.
- Winkler, D.E., K.C. Lubetkin, A.A. Carrell, M.D. Jabis, Y. Yang and L.M. Kueppers. 2019. Chapter 12 - Responses of alpine plant communities to climate warming. In: (Ed.): J.E.B.T.-E.C. of S.W. Mohan. Academic Press. pp. 297-346.

(Received for publication 25 May 2019)